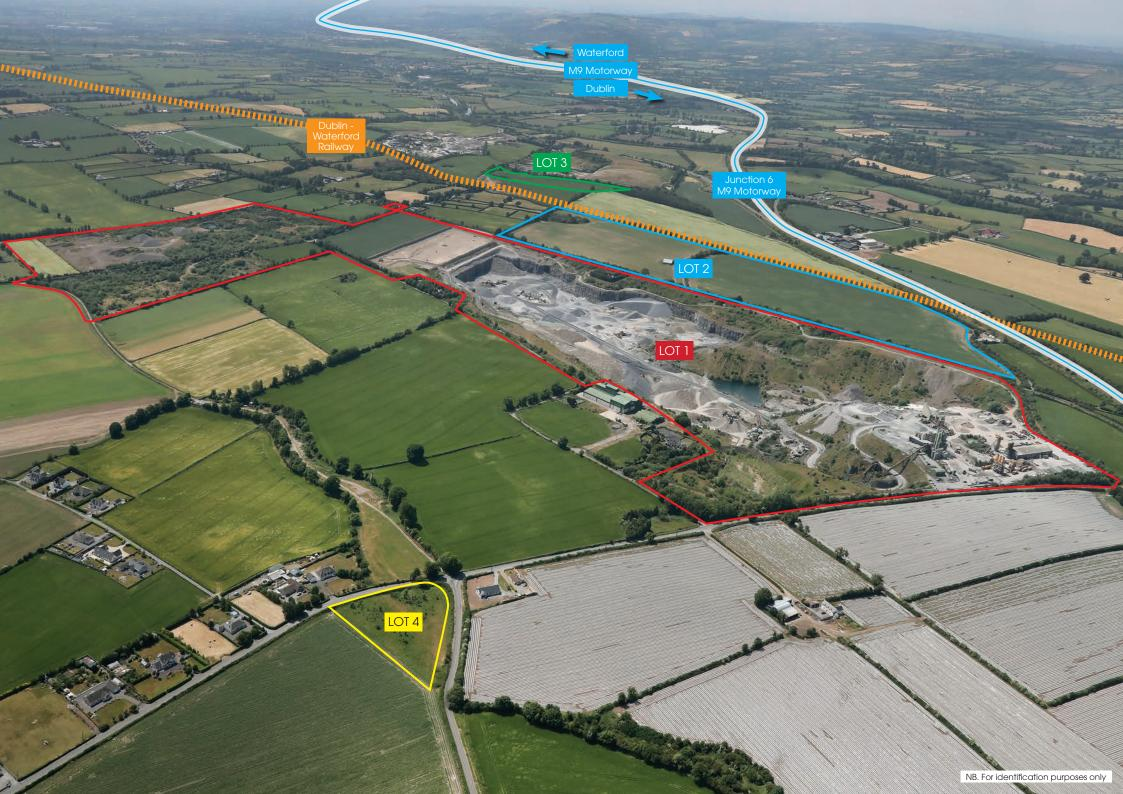


CLONMELSH QUARRY & SURROUNDING LANDS

Clonmelsh, County Carlow

For Sale





PORTFOLIO SUMMARY

Clonmelsh Quarry comprises an operational quarry and surrounding lands located in Clonmelsh, Co. Carlow.

At present, the quarry is active by way of a rolling annual licence agreement to Plazamont Limited at an annual licence consideration of €270,000 per annum exclusive.

The portfolio is for sale in one or more lots on the instructions of the Receivers Paul McCann and Stephen Tennant of Grant Thornton.

Non-disclosure agreements are available from the office of QRE Real Estate Advisers prior to accessing the designated data site.

LOTS FOR SALE

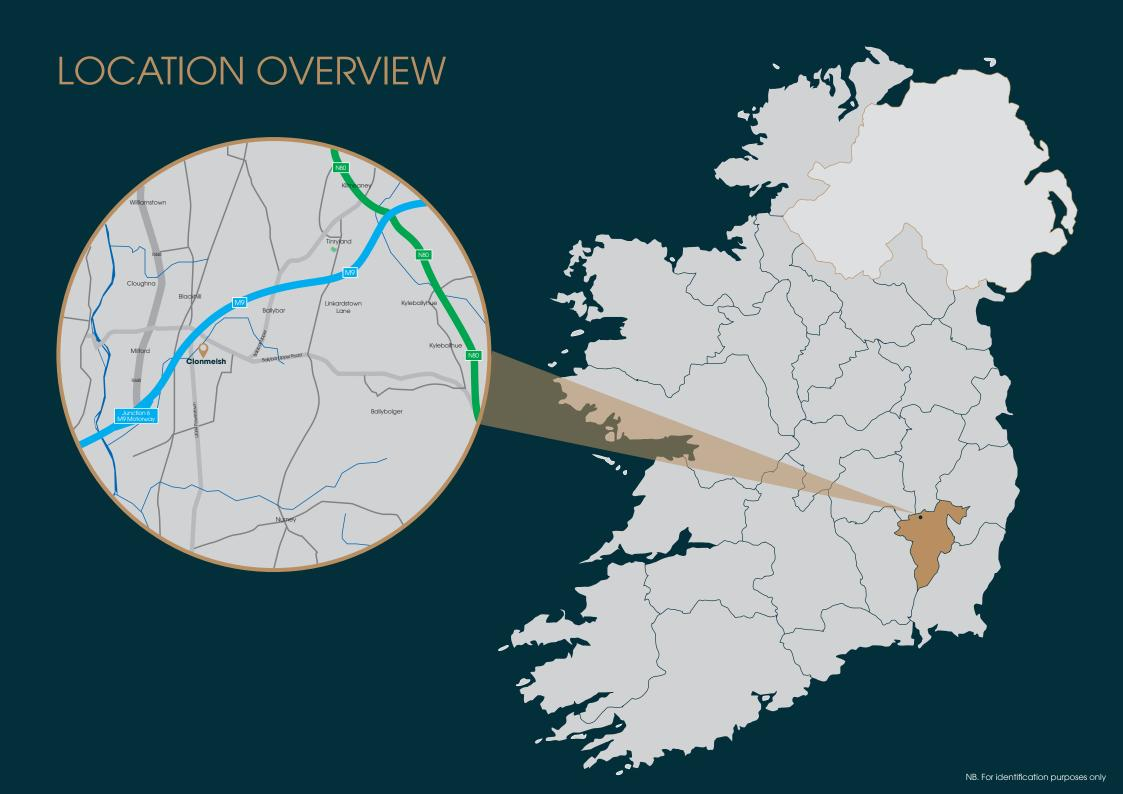
LOT 1 - Clonmelsh Quarry - €6,250,000

LOT 2 - Agricultural Lands (adjacent Clonmelsh Quarry) - €1,050,000

LOT 3 - Powerstown Lands - €75,000

LOT 4 - Ballybar Lands - €25,000

LOT 5 - The Entire - €7,400,000



LOT 1 - CLONMELSH QUARRY

SUMMARY: Clonmelsh Quarry comprises an operational quarry of 107.94 hectares (approximately 266 acres), located approximately 6km south of Carlow Town. Clonmelsh is situated 75km southwest of Dublin City and the quarry is conveniently located 1.8km from Junction 6 of the M9 Dublin to Waterford Motorway. The quarry is licenced to Plazamont Limited under a rolling licence agreement from the 1st of April 2018 at a annual licence fee of €270,000 exclusive of VAT.

PLANNING: The quarry is fully operational and has planning permission for: quarrying activities, concrete production, tarmacadam production and concrete product production. under the following An Bord Pleanála references; ABP-300034-17; ABP-300037-17; ABP-300425-17. The property falls within the Carlow County Development Plan 2022-2028.



LOT 2 - AGRICULTURAL LANDS (Adjacent Clonmelsh Quarry)

SUMMARY: The subject lands are regular in shape and are located adjacent to Clonmelsh Quarry and comprise of approximately 38 hectares / 95 acres of agricultural land. The subject lands are occupied by way of a conacre agreement.



LOT 3 - POWERSTOWN LANDS

SUMMARY: Powerstown Lands comprise irregular shaped lands of approximately 5 hectares / 12 acres. The lands are located approximately 2km southwest from the entrance to Clonmelsh Quarry and are located adjacent the Powerstown Civic Amenity Site. These lands are approximately 500m north of Kilcarrig Quarry and approximately 600m south of junction 6 of the M9 motorway.



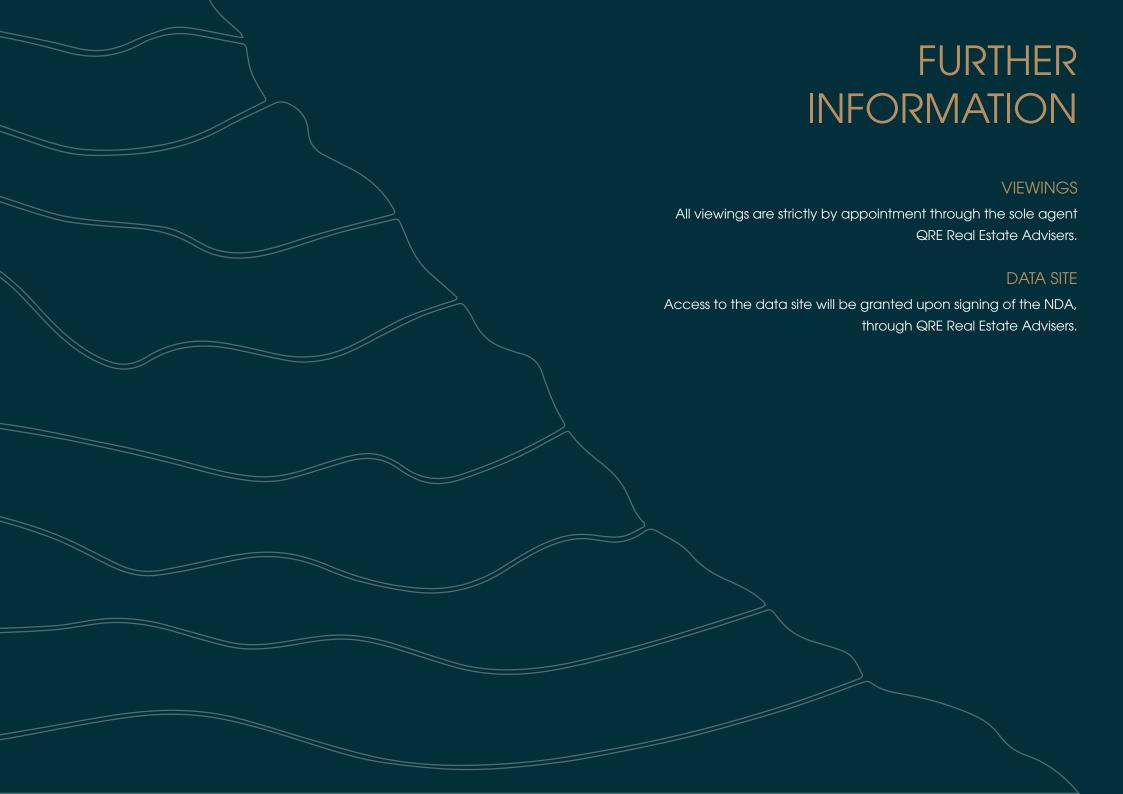
LOT 4 - BALLYBAR LANDS

SUMMARY: The Ballybar Lands comprise a triangular site of approximately 0.9 hectares / 2.2 acres. The lands are located 750m to the east of the entrance to Clonmelsh Quarry. The lands are on the corner of the Ballybar Upper and Ballybar Upper Road.



LOT 5 - THE ENTIRE





AGENTS DETAILS

AGENTS

Bryan Garry

Director

E: bryan.garry@qre.ie M: +353 (0) 83 391 8649

Harry Byrne

Senior Surveyor

E: harry.byrne@qre.ie M: +353 (0) 86 855 6927

Jonathan Donnelly

Surveyor

E: jonathan.donnelly@qre.ie M: +353 (0) 87 701 8812



SOLICITOR

Áine Murphy

E: aine.murphy@mccannfitzgerald.com

Philip Flaherty

E: philip.flaherty@mccannfitzgerald.com

McCann Fitzgerald LLP Riverside One, Sir John Rogerson's Quay, Dublin 2

McCann FitzGerald

PSRA Registration No. 003587. The agents on their own behalf and on behalf of the vendor/lessor of this property, give notice that: (a) these particulars do not constitute in whole or in part an offer or contract for sale or lease; (b) none of the statements contained in these particulars as to the property are to be relied on as statements or representations of fact; and (c) the vendor/lessor does not make or give, and neither the agents nor any of its members or any person in its employment has any authority to make or give, any representation, or warranties, undertakings and contractual obligations to be given or undertaken by the sendor/lessor are those contained and expressly referred to in the written contract for sale or agreement for lease between the vendor/lessor and a purchaser or tenant. Prospective purchasers or tenants are strongly advised to: (a) satisfy themselves as to the correctness of each statement contained in these particulars; (b) inspect the property and the neighbouring area; (c) ensure that any items expressed to be included are available and in working order; (d) arrange as full structural (and where appropriate environmental) survey of the property; and (e) carry out all necessary searches and enquiries. Any representation including descriptions, dimensions, references to condition and are believed to be correct, but any intending purchaser or tenant should not rely on them as statements or representations of fact but must satisfy themselves (at their own expense) as to their correctness.